### **RESOLUTION NO. 2020-195**

A RESOLUTION OF THE CITY COUNCIL OF THE CITY OF ELK GROVE APPROVING THE FINAL MAP FOR STERLING MEADOWS UNIT 2C SUBDIVISION (SUBDIVISION NO. 01-130-2C) AND AUTHORIZING THE CITY MANAGER TO EXECUTE THE SUBDIVISION IMPROVEMENT AGREEMENT (CEQA EXEMPT)

**WHEREAS**, the City of Elk Grove (City) approved the Large Lot and Small Lot Tentative Subdivision Maps for the Sterling Meadows Project (EG-01-130) on May 28, 2008; and

**WHEREAS**, the Final Map for Phase I of the Sterling Meadows Large Lot Subdivision was approved by the City Council on April 9, 2014, and the Final Map for Phase 2 of the Sterling Meadows Large Lot Subdivision was approved by the City Council on September 23, 2015; and

**WHEREAS**, consistent with the previously-approved Tentative Subdivision Maps and Phase 2 Large Lot Final Map, Lennar Homes of California, Inc., a California corporation (Developer), submitted to the City for approval a Small Lot Final Map for Unit 2C; and

**WHEREAS**, staff has reviewed the Final Map for Sterling Meadows Unit 2C (Subdivision No. 01-130-02C) (Final Map) and finds it technically correct and that all applicable Final Map conditions of approval have been satisfied; and

**WHEREAS**, a Subdivision Improvement Agreement for the Final Map has been approved by the City Attorney and bonds have been posted to the City for the construction of the required improvements; and

**WHEREAS**, the Final Map is statutorily exempt from the California Environmental Quality Act (CEQA) Statutory Exemptions, Title 14 of the California Code of Regulations Section 15268(b)(3) Ministerial Projects, approval of final subdivision maps, and a Notice of Exemption will be filed with Sacramento County after the filing of this map.

**NOW, THEREFORE, BE IT RESOLVED** that the City Council of the City of Elk Grove hereby:

- Finds the location and configuration of the lots to be created by the Final Map for Sterling Meadows Unit 2C Subdivision (Subdivision No. 01-130-2C) substantially comply with the previously approved Large Lot Final Map for Phase 2; and
- 2) Finds the Final Map to be statutorily exempt from the California Environmental Quality Act (CEQA), Statutory Exemptions, Title 14 of the California Code of Regulations Section 15268(b)(3) Ministerial projects, approval of final subdivision maps; and
- 3) Pursuant to Government Code Section 66458, approves the Final Map for Sterling Meadows Unit 2C Subdivision (Subdivision No. 01-130-02C), a copy of which is attached as Exhibit A and made part of this Resolution; and

4) Authorizes the City Manager to execute the Subdivision Improvement Agreement for the Final Map and directs the City Clerk to transmit the Final Map to the County Recorder of the County of Sacramento for filing.

PASSED **AND ADOPTED** by the City Council of the City of Elk Grove this 26  $^{th}$  day of August 2020

STEVE LY, MAYOR of the CITY OF ELK GROVE

ATTEST:

APPROVED AS TO FORM:

NDGREN, SITY CLERK O ONATHAN P. HOBBS, CITY ATTORNEY

## **EXHIBIT A**

#### OWNER'S STATEMENT

THE UNDERSIGNED HEREBY CONSENTS TO THE PREPARATION AND FILING OF THIS FINAL MAP SUBDIVISION NO. 01-130.02C, STERLING MEADOWS UNIT 2C AND OFFERS FOR DEDICATION AND DOES HEREBY DEDICATE THE FOLLOWING:

THE FOLLOWING REAL PROPERTY IS HEREBY OFFERED FOR DEDICATION IN FEE SIMPLE: PURSUANT TO THE PROVISION OF SECTION 7050 OF THE GOVERNMENT CODE WE HEREBY IRREVOCABLY OFFER FOR DEDICATION IN FEE SIMPLE LOTS A AND B TO THE CITY OF ELK GROVE.

THE REAL PROPERTY DESCRIBED BELOW ARE DEDICATED AS EASEMENTS:

TO THE CITY OF ELK GROVE FOR PUBLIC USE, LOTZ PARKWAY, CLASSICAL WAY, CRESCENDO WAY ENCORE WAY, ETUDE WAY, PRELUDE WAY AND TENOR WAY WITHIN THE BOUNDARIES OF THE MAP SHOWN HEREON FOR PUBLIC STREET PURPOSES, SUBJECT TO IMPROVEMENT.

AN EASEMENT FOR PUBLIC UTILITY FOR PLANTING AND MAINTAINING TREES, INSTALLATION AND MAINTENANCE OF ELECTROLIERS, TRAFFIC CONTROL DEVICES, WATER AND GAS PIPES, AND FOR UNDERGROUND WIRES AND CONDUITS FOR ELECTRICAL. TELEPHONE AND TELEVISION SERVICES TOGETHER WITH ANY AND ALL APPURTENANCES PERTAINING THERETO, ON, OVER, UNDER AND ACROSS THOSE STRIPS OF LAND LYING ADJACENT TO THE PARKWAYS AND WAYS AS SHOWN HEREON AND DESIGNATED AS "PUBLIC UTILITY EASEMENT" (P.U.E.).

RIGHT OF WAY AND EASEMENTS ON BEHALF OF THE PUBLIC FOR THE USE OF A PEDESTRIAN WALKWAY, ON OVER, AND ACROSS THOSE STRIPS OF LAND SHOWN HEREON AND DESIGNATED

TO THE CITY OF ELK GROVE AN EASEMENT FOR VISIBILITY TO BE KEPT FREE FROM SIGNS, HEDGES, STRUCTURES, NATURAL GROWTH, FENCES OR OTHER OBSTRUCTIONS TO THE VIEW HIGHER THAN TWO FEET SIX INCHES (2'-6") ABOVE THE NEAREST PAVEMENT SURFACE WITHIN THE AREA OVER AND ACROSS THE LAND DESIGNATED HEREON AS "VISIBILITY EASEMENT" (V.E.).

THE FOLLOWING IS A DEDICATION OF ACCESS RIGHTS: THE EXCLUSIVE RIGHT OF VEHICULAR INGRESS ANDIOR EGRESS IS GRANTED TO THE CITY OF ELK GROVE ACROSS THE LOT LINES SHOWN HEREON AND DESIGNATED "NO INGRESS OR EGRESS RIGHT LINE" (1/1/1/).

LENNAR HOMES OF CALIFORNIA, A CALIFORNIA CORPORATION LARRY GUALCO

#### NOTARY'S ACKNOWLEDGMENT

A NOTARY PUBLIC OR OTHER OFFICER COMPLETING THIS CERTIFICATE VERIFIES ONLY THE IDENTITY OF THE INDIVIDUAL WHO SIGNED THE DOCUMENT TO WHICH THIS CERTIFICATE IS ATTACHED, AND NOT THE TRUTHFULNESS, ACCURACY OR VALIDITY OF THAT DOCUMENT.

STATE OF CALIFORNIA

COUNTY OF Placer on July 28, 2020 BEFORE ME, Monigue Reynolds, A NOTARY PUBLIC

PERSONALLY APPEARED HATY GVA (CO)
WHO PROVED TO ME ON THE BASIS OF SATISFACTORY EVIDENCE TO BE THE PERSONAL WHOSE NAME(S) IS/ARE SUBSCRIBED TO THE WITHIN INSTRUMENT AND ACKNOWLEDGED TO ME THAT HEISMETHEY EXECUTED THE SAME IN HISHERTHEIR AUTHORIZED CAPACITY(IES), AND THAT BY HISHERTHEIR SIGNATURES) ON THE INSTRUMENT THE PERSONS, OR THE ENTITY UPON BEHALF OF WHICH THE PERSON(\$) ACTED, EXECUTED THE INSTRUMENT.

I CERTIFY UNDER PENALTY OF PERJURY UNDER THE LAWS OF THE STATE OF CALIFORNIA THAT THE FOREGOING PARAGRAPH IS TRUE AND CORRECT.

WITNESS MY HAND AND OFFICIAL SEAL

Monique Ruinolds Monique Reynolds

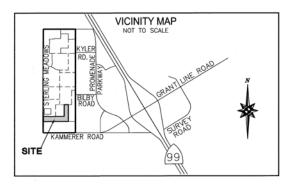
MY PRINCIPAL PLACE OF BUSINESS IS

MY COMMISSION EXPIRES: 1001.24, 20 MY COMMISSION NUMBER: 217/05/

#### SOILS REPORT

A PRELIMINARY SOILS REPORT WAS PREPARED BY WALLACE KUHL & ASSOCIATES, DATED OCTOBER 11, 2013, FILE NO, WKA NO. 9927.02. A COPY OF THIS REPORT IS ON FILE FOR PUBLIC INSPECTION AT THE PUBLIC WORKS DEPARTMENT OF THE CITY OF ELK GROVE.

COUNTY



#### SURVEYOR'S STATEMENT

THIS MAP WAS PREPARED BY ME OR UNDER MY DIRECTION AND IS BASED UPON A FIELD SURVEY IN CONFORMANCE WITH THE REQUIREMENTS OF THE SUBDIVISION MAP ACT AND LOCAL ORDINANCE AT THE REQUEST OF THE TRUE LIFE COMPANIES. IN OCTOBER 2017. HEREBY STATE THAT THIS FINAL MAP SUBSTANTIALLY CONFORMS TO THE CONDITIONALLY APPROVED TENTATIVE MAP; THAT THE MONUMENTS WILL BE OF THE CHARACTER AND WILL OCCUPY THE POSITIONS AS INDICATED AND WILL BE SET BY DECEMBER 31, 2021; AND THAT SAID MONUMENTS WILL BE SUFFICIENT TO ENABLE THE SURVEY TO BE RETRACED AND TIE NOTES TO ALL CENTERLINE MONUMENTS WILL BE PROVIDED TO THE CITY OF ELK GROVE PRIOR TO THE ABOVE DATE

THE TOTAL AREA OF THIS SUBDIVISION IS 10.587± ACRES, CONSISTING OF 70 RESIDENTIAL LOTS TOTALING 6.872± ACRES. 2 LANDSCAPE LOTS TOTALING 0.403± ACRES AND STREET RIGHT-OF-WAY TOTALING 3.312+ ACRES

MACKAY & SOMPS CIVIL ENGINEERS, INC.



PAUL FERGUSON P.L.S 9265 EXP. MARCH 31

DATE: 7.28.2020

#### SURVEYOR'S STATEMENT

I HEREBY STATE THAT I HAVE EXAMINED THIS SUBDIVISION NO. 01-130.02C, STERLING MEADOWS UNIT 2C, AND FIND IT TO BE TECHNICALLY CORRECT.



WILLIAM J. STANTON REGISTRATION EXPIRES: 12-31-2020 DATE

#### CITY ENGINEER'S STATEMENT

I HEREBY STATE THAT I HAVE EXAMINED THIS FINAL MAP OF SUBDIVISION NO.01-130.02C, STERLING MEADOWS UNIT 2C, AND FIND THAT IT SUBSTANTIALLY COMPLIES WITH THE TENTATIVE MAP APPROVED BY THE CITY COUNCIL OF THE CITY OF ELK GROVE ON MAY 28, 2008, AND ANY APPROVED ALTERATIONS THEREOF; THAT ALL APPLICABLE PROVISIONS OF THE SUBDIVISION MAP ACT AND LOCAL ORDINANCES HAVE BEEN COMPLIED WITH.



ROBERT K. MURDOCH CITY ENGINEER, CITY OF ELK GROVE R.C.E. NO. 47644 EXPIRATION DATE: 12-31-2021

DATE:

#### CITY CLERK'S STATEMENT

I, JASON LINDGREN, CITY CLERK OF THE CITY OF ELK GROVE, HEREBY STATE THAT THE CITY COUNCIL OF THE CITY OF ELK GROVE HAS APPROVED THIS FINAL MAP SUBDIVISION NO. 01-130.02C, STERLING MEADOWS UNIT 2C. AND ACCEPTED ON BEHALF OF THE PUBLIC SUBJECT TO IMPROVEMENT CLASSICAL WAY, LOTZ PARKWAY, CRESCENDO WAY, ENCORE WAY, ETUDE WAY, PRELUDE WAY AND TENOR WAY FOR PUBLIC STREET PURPOSES, ACCEPTED THE PUBLIC UTILITY FASEMENTS PEDESTRIAN EASEMENTS AND VISIBILITY EASEMENT, ACCEPTED THE DEDICATION OF THE INGRESS AND EGRESS RIGHTS AND CONSENTED TO THE IRREVOCABLY OFFER OF DEDICATION IN FEE SIMPLE



JASON LINDGREN, CITY CLERK

DATE

#### DECODDEDIC CTATEMENT

KECOKDE	KOSIAIEWE	ZIN I			
ILED THIS PAGE NCLUDED IN THIS ILE IN THIS OFFIC	FINAL MAP BEING VES	, 2020, AT F MACKAY & SOMPS CIVIL ENG TED AS PER CERTIFICATE NO.	GINEE	IN BOOK RS, INC. 1	OF MAPS, AT
RECORDER OF SA STATE OF CALIFO	CRAMENTO COUNTY RNIA	DOCUMENT NO.:			
Y:		FEE:\$_			
DEPUTY	CLIDDIV	CION NO 04	120	000	

# SUBDIVISION NO. 01-130.02C STERLING MEADOWS

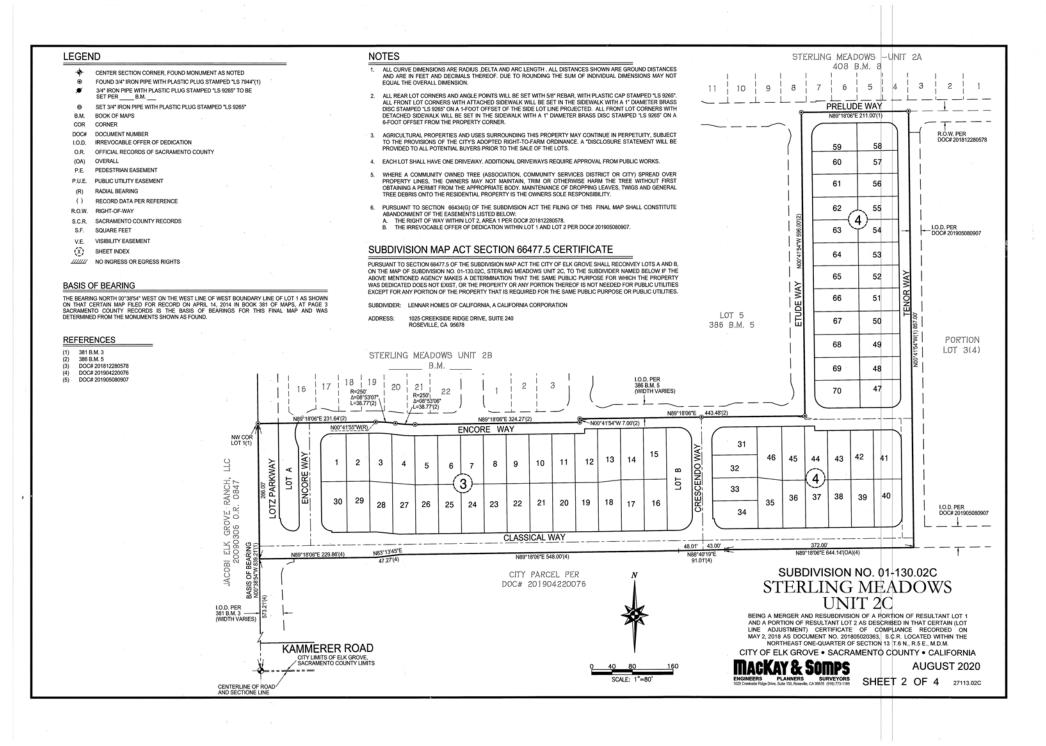
BEING A MERGER AND RESUBDIVISION OF A PORTION OF RESULTANT LOT 1 AND A PORTION OF RESULTANT LOT 2 AS DESCRIBED IN THAT CERTAIN (LOT LINE ADJUSTMENT) CERTIFICATE OF COMPLIANCE RECORDED ON MAY 2, 2018 AS DOCUMENT NO. 201805020363, S.C.R. LOCATED WITHIN THE NORTHEAST ONE-QUARTER OF SECTION 13 T.6 N., R.5 E., M.D.M

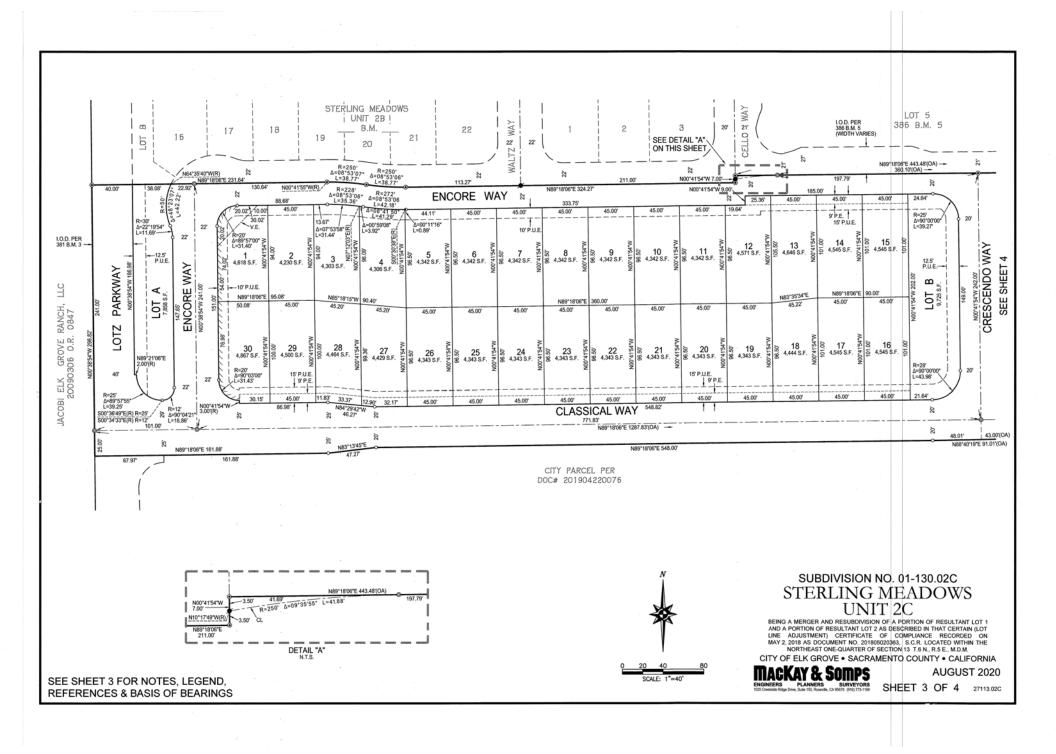
CITY OF ELK GROVE . SACRAMENTO COUNTY . CALIFORNIA

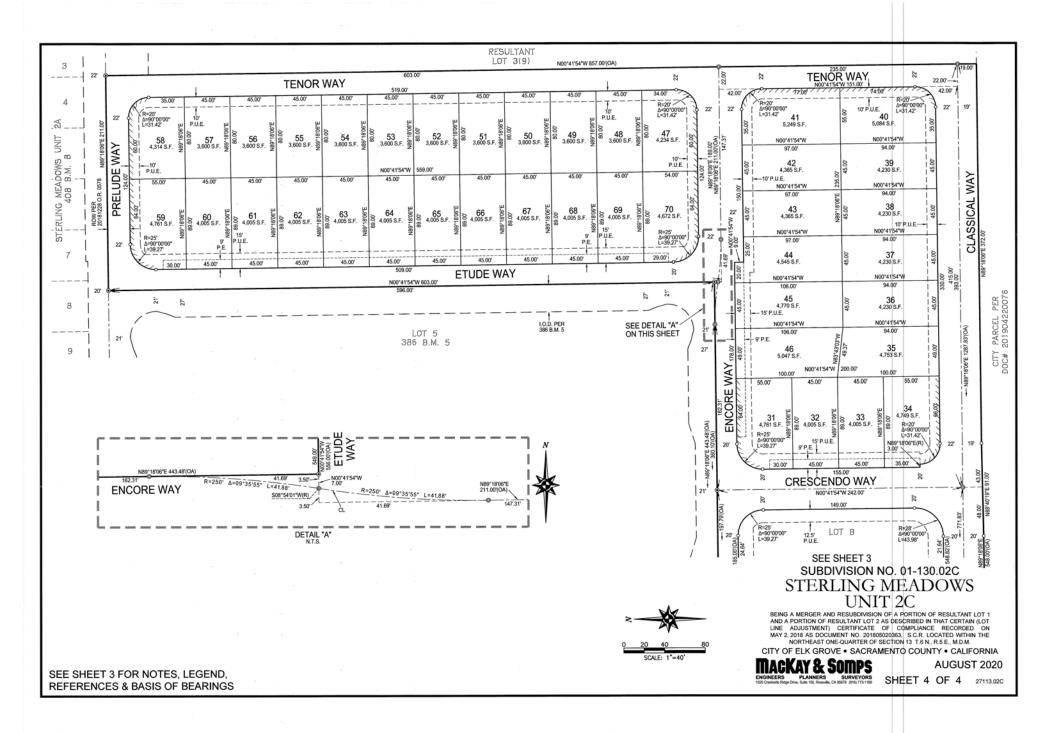


AUGUST 2020

SHEET 1 OF 4 27113.02C







## CERTIFICATION ELK GROVE CITY COUNCIL RESOLUTION NO. 2020-195

STATE OF CALIFORNIA	)	
COUNTY OF SACRAMENTO	)	SS
CITY OF ELK GROVE	)	

I, Jason Lindgren, City Clerk of the City of Elk Grove, California, do hereby certify that the foregoing resolution was duly introduced, approved, and adopted by the City Council of the City of Elk Grove at a regular meeting of said Council held on August 26, 2020 by the following vote:

AYES: COUNCILMEMBERS: Ly, Detrick, Hume, Nguyen, Suen

NOES: COUNCILMEMBERS: None

ABSTAIN: COUNCILMEMBERS: None

ABSENT: COUNCILMEMBERS: None

Jason Lindgren, City Clerk City of Elk Grove, California